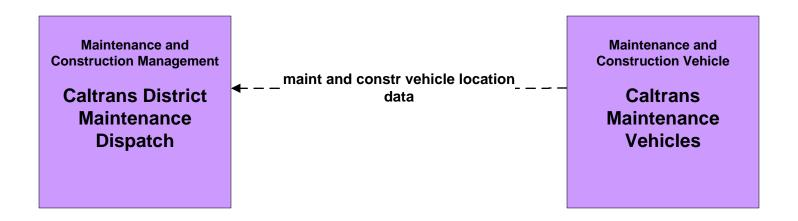
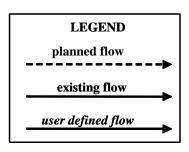
California Statewide ITS Architecture

Customized Market Package Diagrams

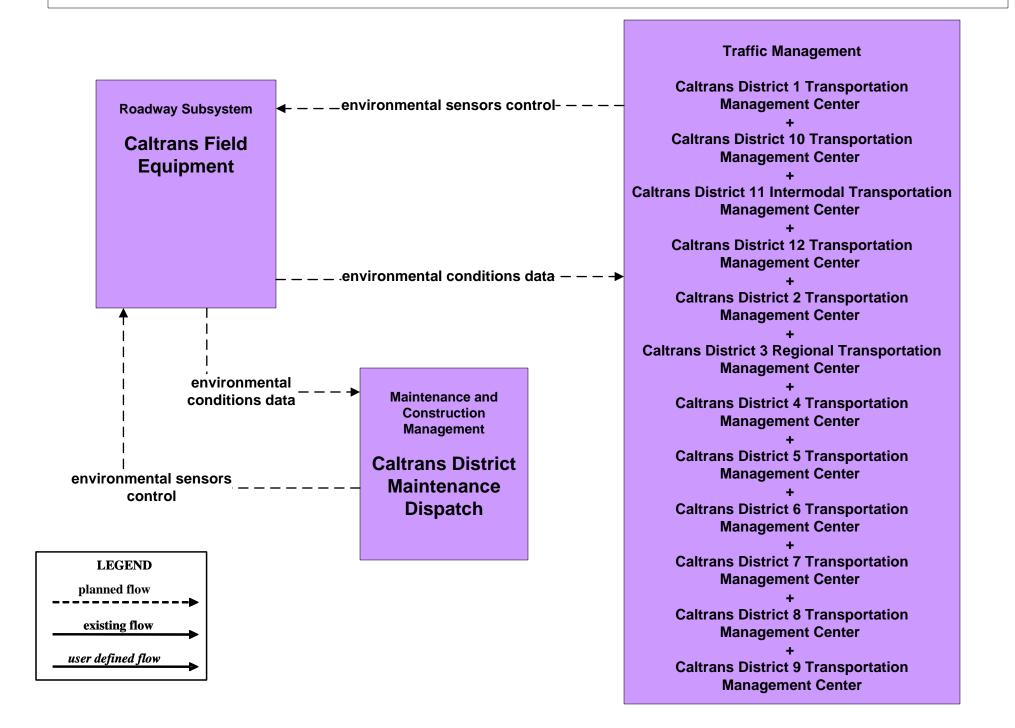
Maintenance and Construction (MC)

MC01 - Maintenance and Construction Vehicle Tracking

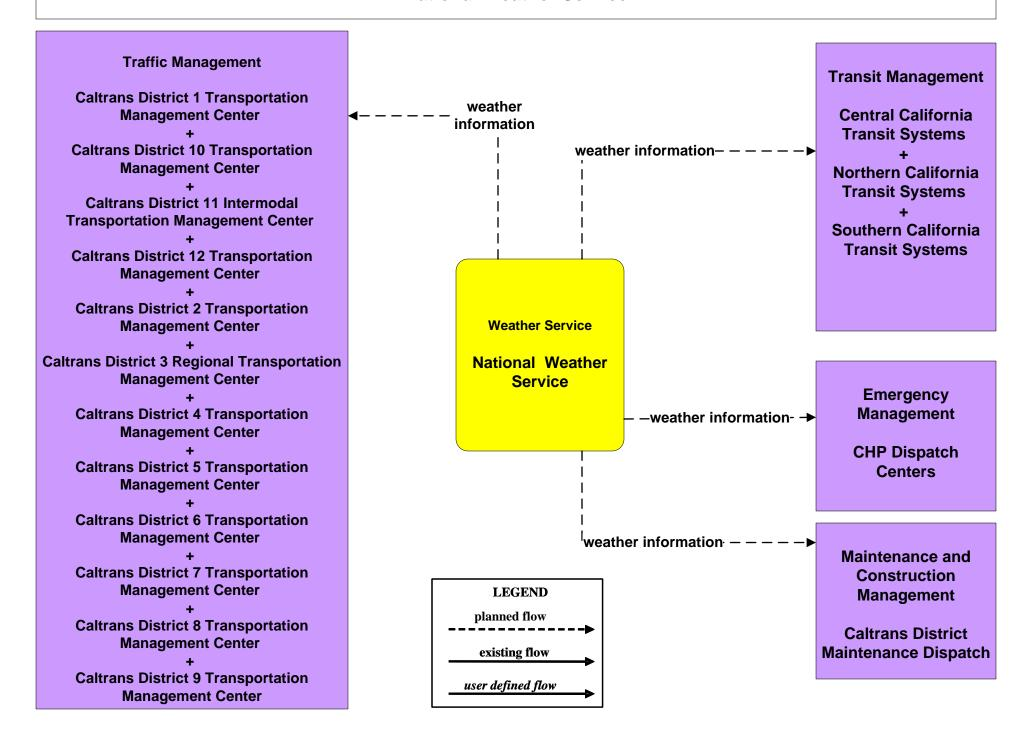




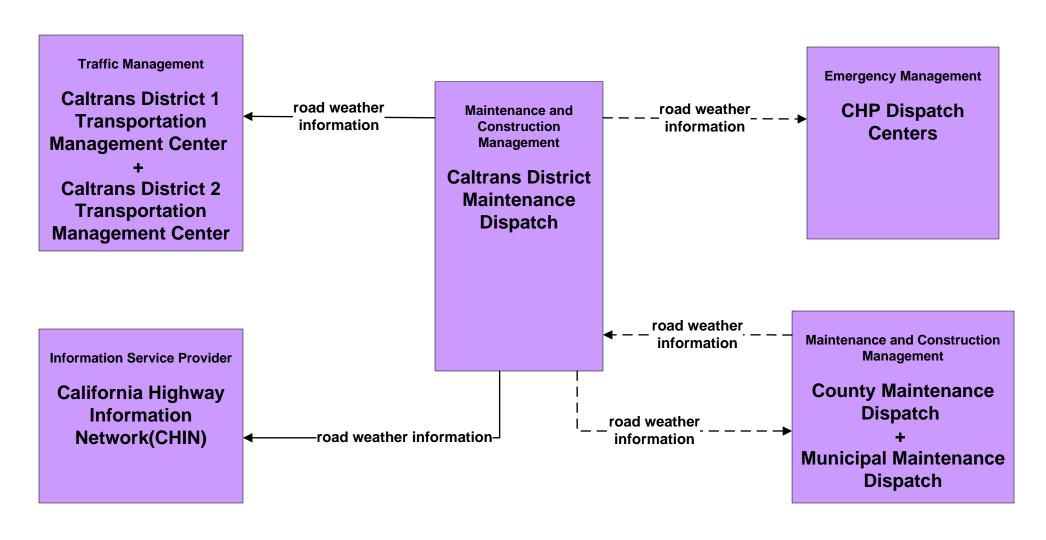
MC03 - Road Weather Data Collection Caltrans

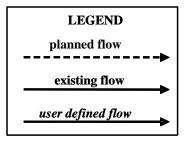


MC04 - Weather Information Processing and Distribution National Weather Service

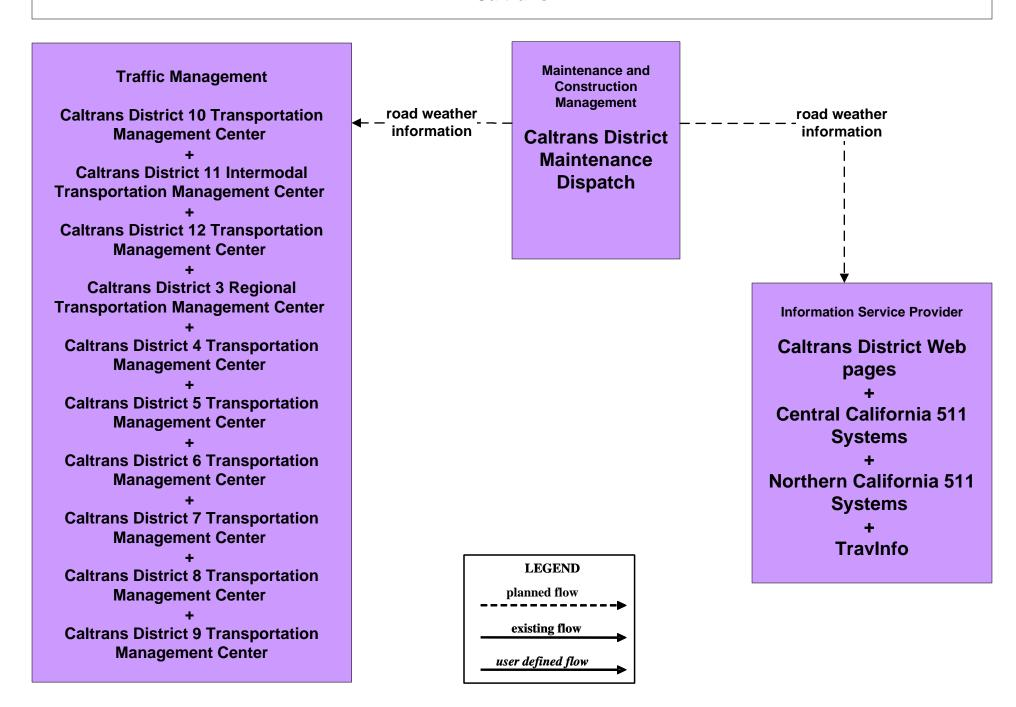


MC04 - Weather Information Processing and Distribution Caltrans

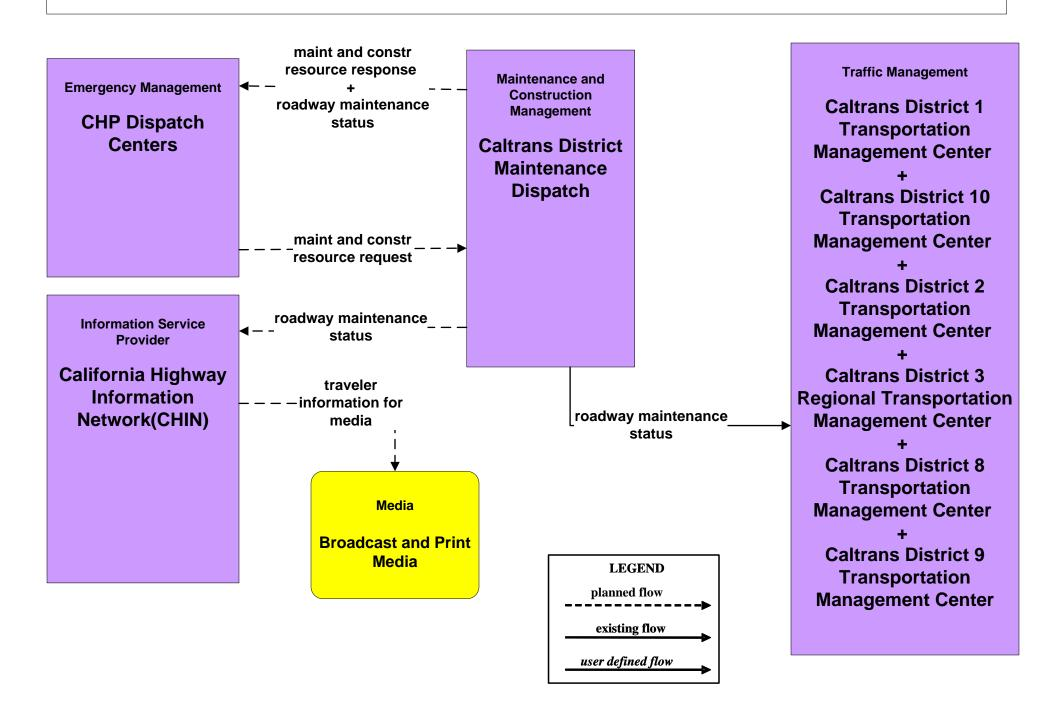




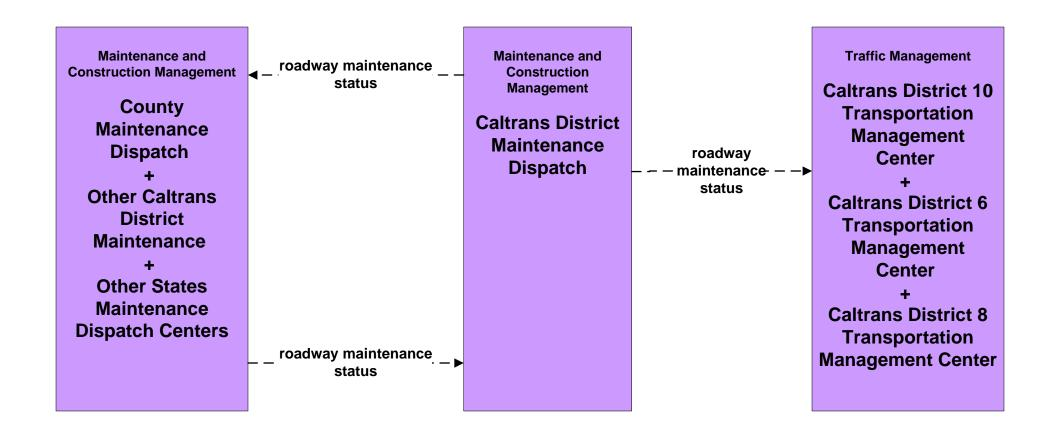
MC04 - Weather Information Processing and Distribution Caltrans

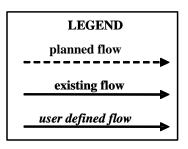


MC06 - Winter Maintenance Caltrans

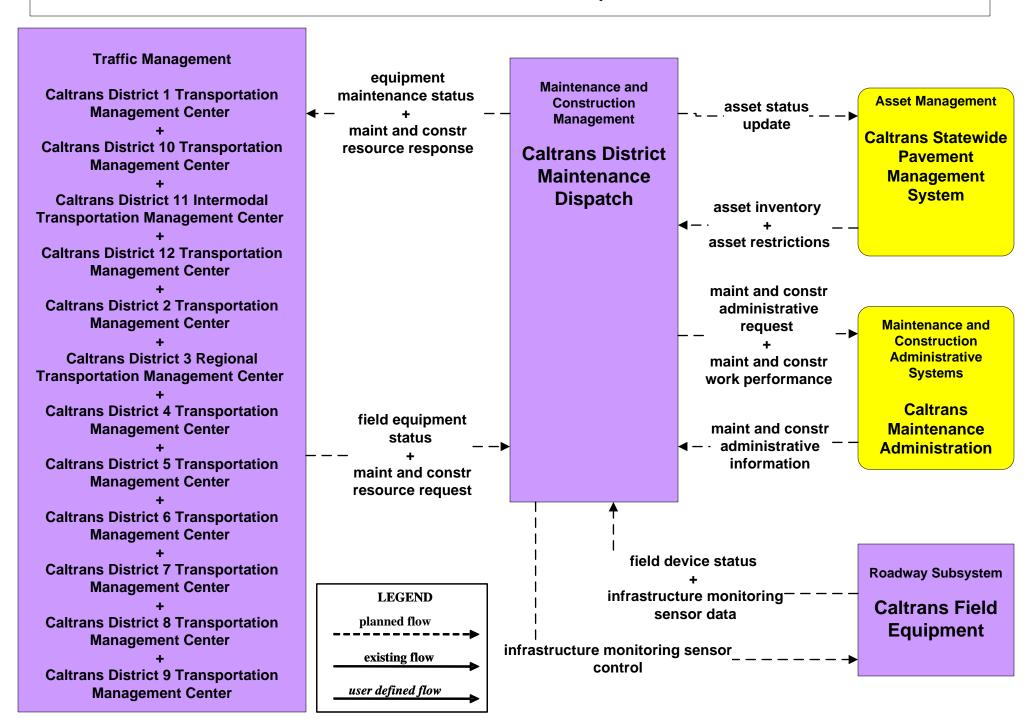


MC06 - Winter Maintenance Caltrans

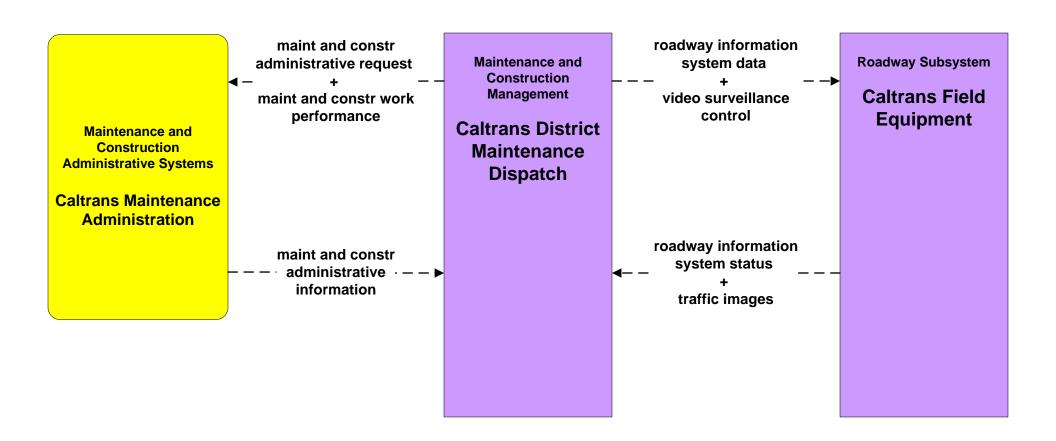


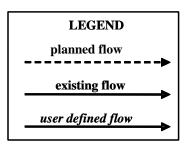


MC07 - Roadway Maintenance and Construction Caltrans Maintenance Dispatch

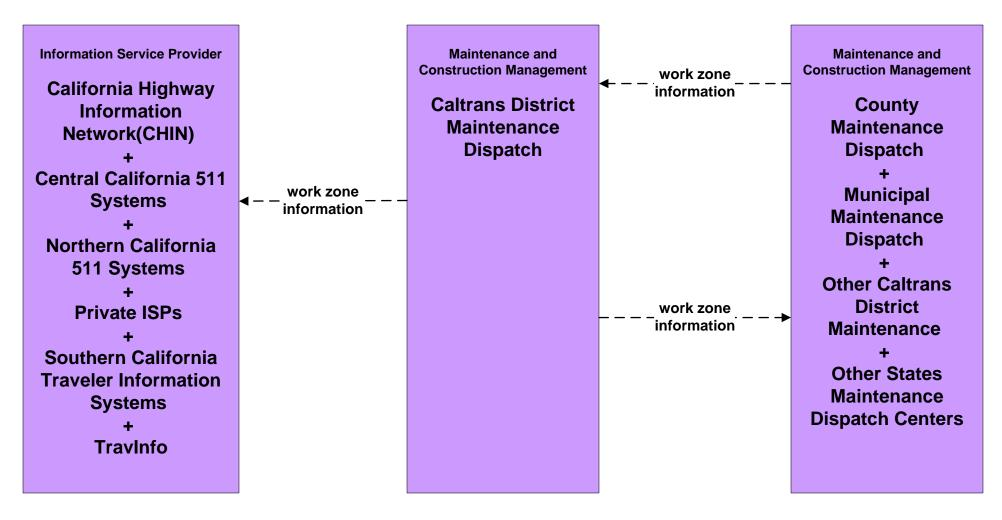


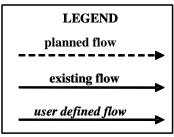
MC08 - Workzone Management Caltrans District Management





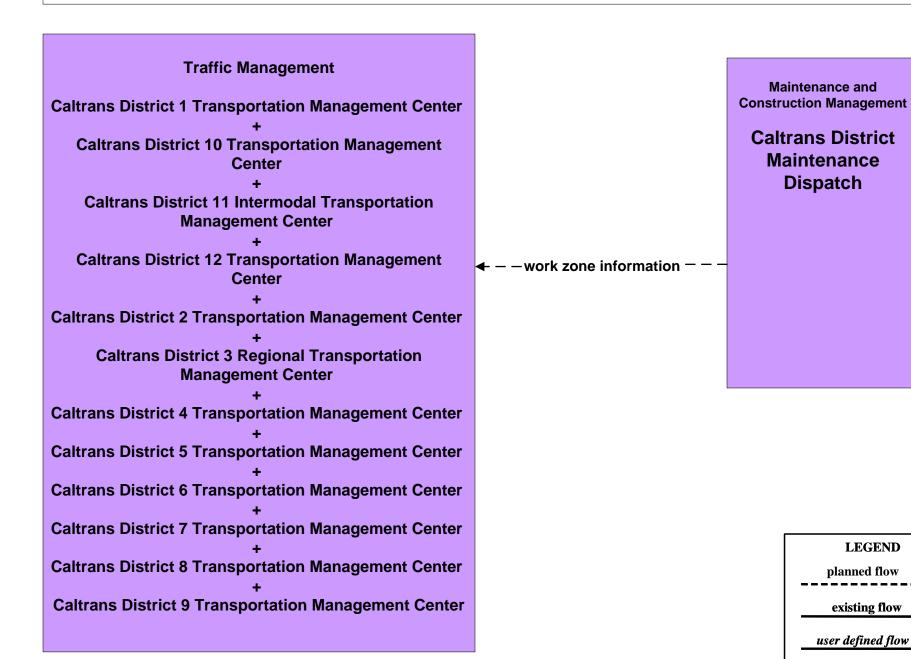
MC08 - Workzone Management Caltrans Maintenance Dispatch Information Dissemination (1)



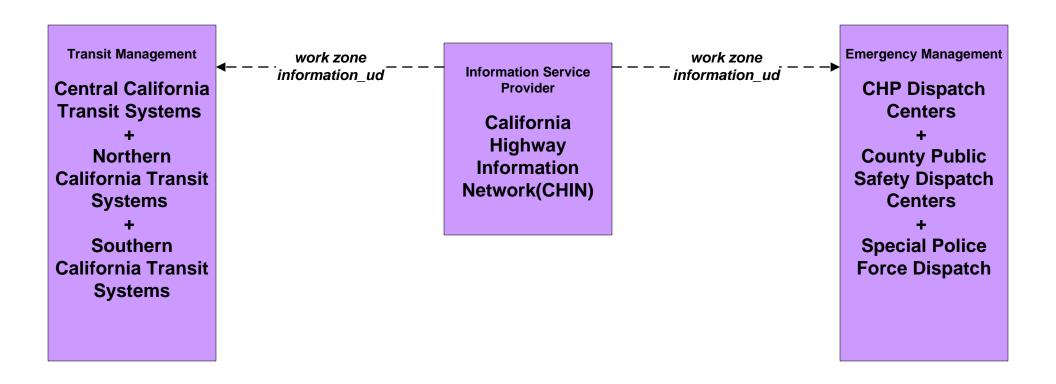


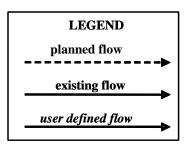
MC08 - Workzone Management Caltrans Maintenance Dispatch Information Dissemination (2)

LEGEND

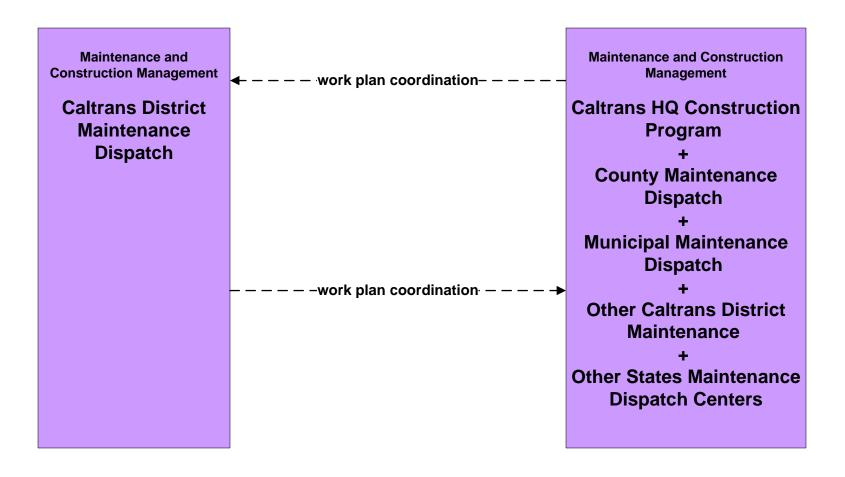


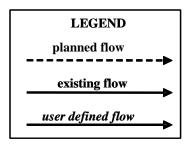
MC08 - Workzone Management California Highway Information Network (CHIN)



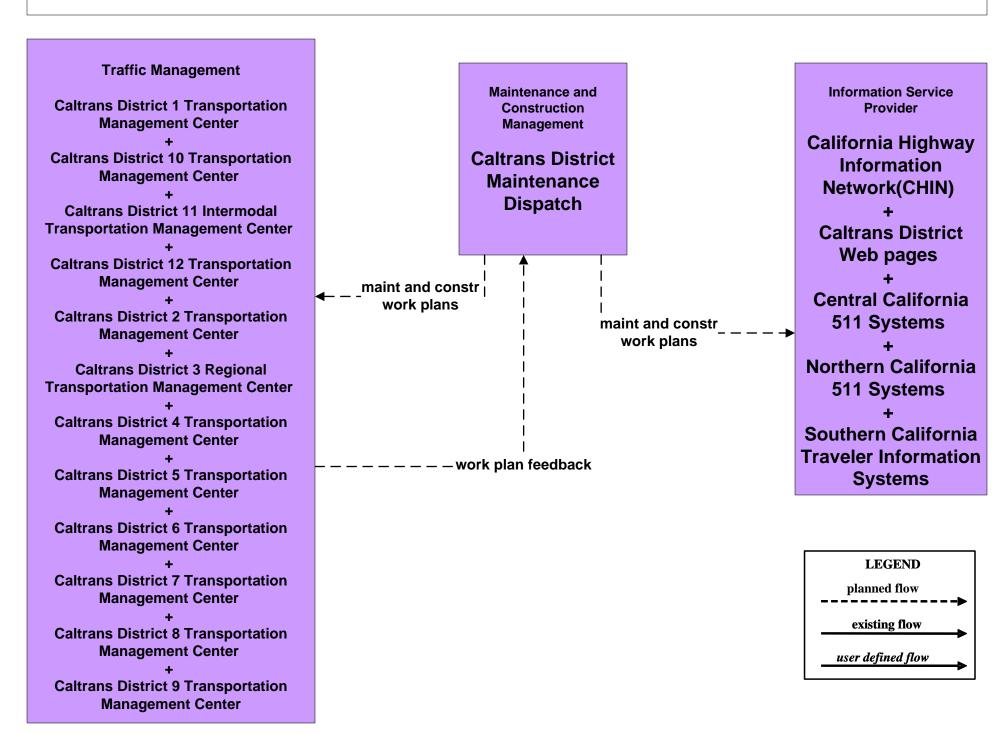


MC10 - Maintenance and Construction Activity Coordination Activity Coordination - Caltrans (1 of 4)

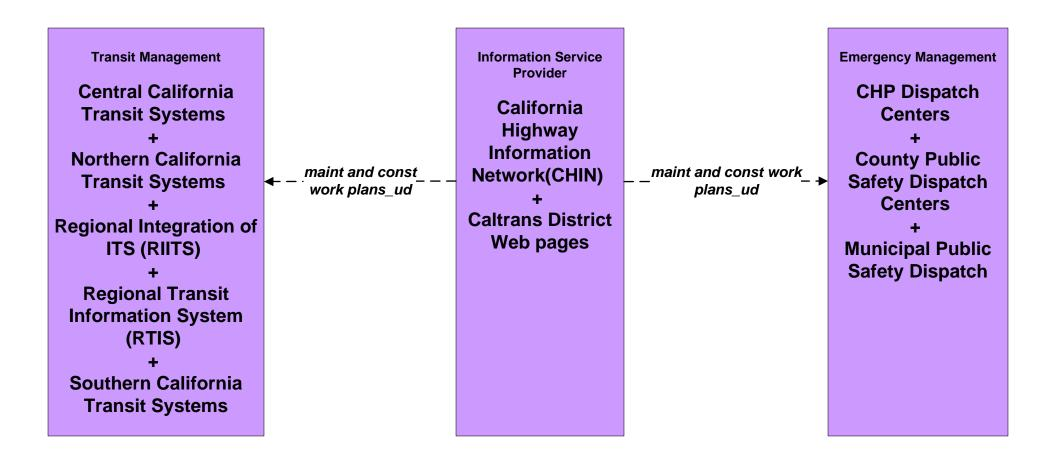


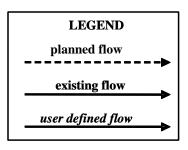


MC10 - Maintenance and Construction Activity Coordination Activity Coordination - Caltrans (2 of 4)

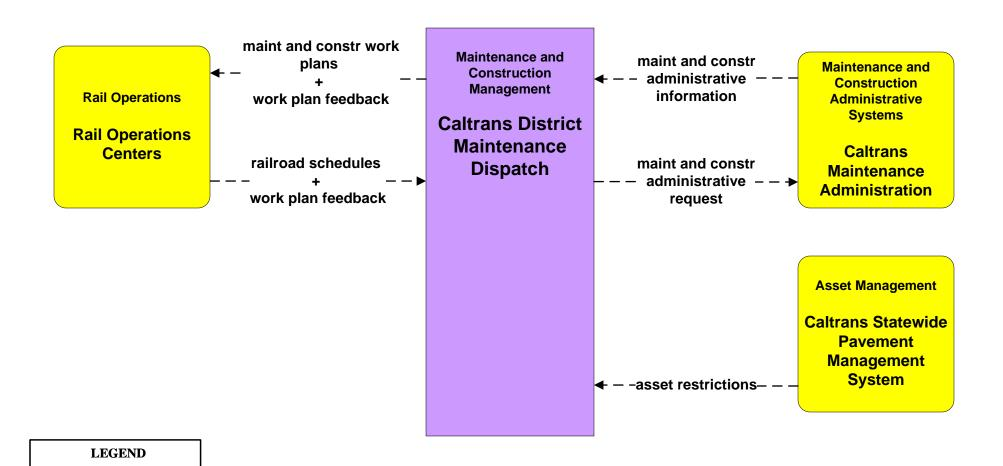


MC10 - Maintenance and Construction Activity Coordination Activity Coordination - Caltrans (3 of 4)





MC10 - Maintenance and Construction Activity Coordination Activity Coordination - Caltrans (4 of 4)



planned flow

existing flow

user defined flow